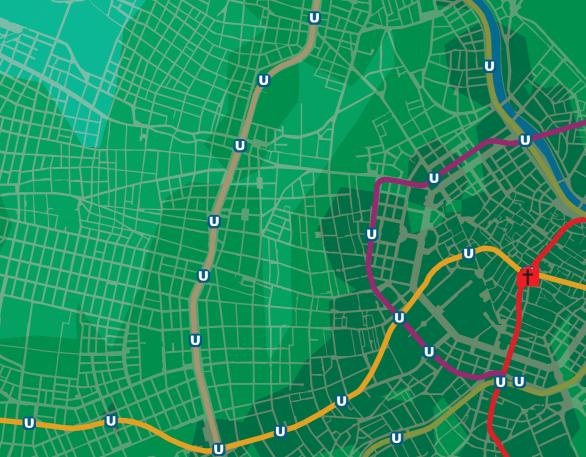
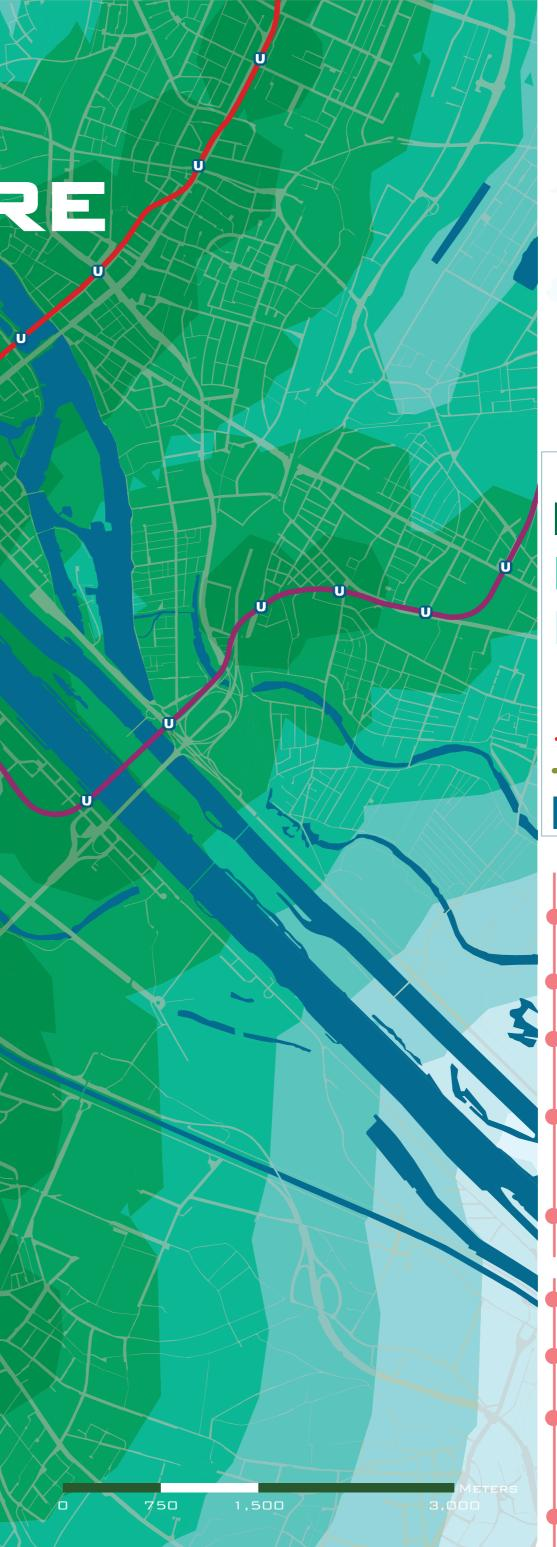
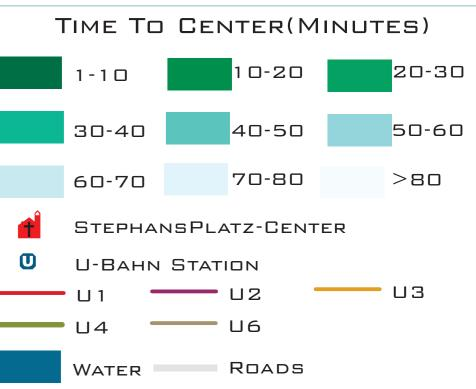
HOW BENTRAL YOU ARE











How this map is made?

12:00 Get time plan of all U-Bahn lines.

8min? Calculate time from every station to Stephansplatz.



Set average walking speed as 80m/min.

Buffer every station with distacens of 80m, 160m...2400m...(Imin,2min...)



Get the exact time from everywhere in Vienna to Stephansplatz with only walking and U-Bahn.

SOURCES:

All data are from: https://www.data.gv.at/

Softwares:

ArcGIS, Adobe Illustrator

Author:

Keni Han, M.Sc. of International Master's Program of Cartograhy, TU Wien

Contact: coney.hanZZ@gmail.com